District Wide Housing Needs Assessment

Newark and Sherwood District Council

Sub Area Summaries

December 2020

Main Contact: Dr. Michael Bullock

Email: michael.bullock@arc4.co.uk

Telephone: 0800 612 9133
Website: www.arc4.co.uk



Table of Contents

	The Call advantage of the con-	_
	The Collingham sub-area	8
	The Mansfield Fringe sub-area	. 11
	The Newark sub-area	. 14
	The Nottingham Fringe sub-area	. 17
	The Rural South sub-area	. 20
	The Sherwood sub-area	. 23
	The Southwell sub-area	. 26
	The Sutton on Trent sub-area	. 29
List of	f Maps	
Map 1	Newark and Sherwood District and its sub-areas	6
List of	f Tables	
	L Towns and villages located in each sub-area	7



Please note that in this report some of the tables include rounded figures. This can result in some column or row totals not adding up to 100 or to the anticipated row or column 'total' due to the use of rounded decimal figures. We include this description here as it covers all tables and associated textual commentary included. If tables or figures are to be used inhouse then we recommend the addition of a similarly worded statement being included as a note to each table used.



This report takes into account the particular instructions and requirements of our client. It is not intended for and should not be relied upon by any third party and no responsibility is undertaken to any third party.

arc⁴ Limited accepts no responsibility or liability for, and makes no representation or warranty with respect to, the accuracy or completeness of any third party information (including data) that is contained in this document.

Registered Address: arc4, 41 Clarendon Road, Sale, Manchester, M33 2DY

Email: <u>businessteam@arc4.co.uk</u> Web: <u>www.arc4.co.uk</u>

arc4 Limited, Registered in England & Wales 6205180 VAT Registration No: 909 9814 77

Directors: Helen Brzozowski and Michael Bullock

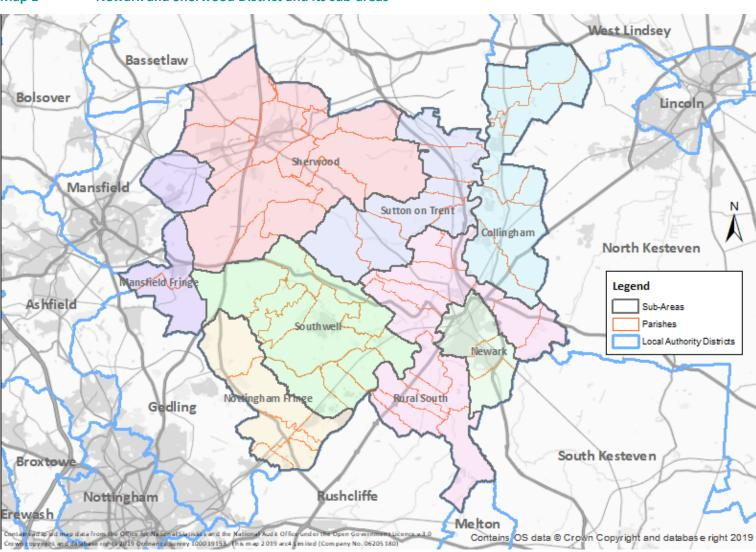


Introduction

1.1 This report summarises information about Newark and Sherwood's 8-sub areas as defined by the council, which is contained in the District Wide Housing Needs Assessment 2020.

- 1.2 This summary report defines the 8 sub areas and their constituent parishes and then presents the key characteristics and findings of the needs assessment for each sub area in alphabetic order.
- 1.3 Infographics have been used to present this information.





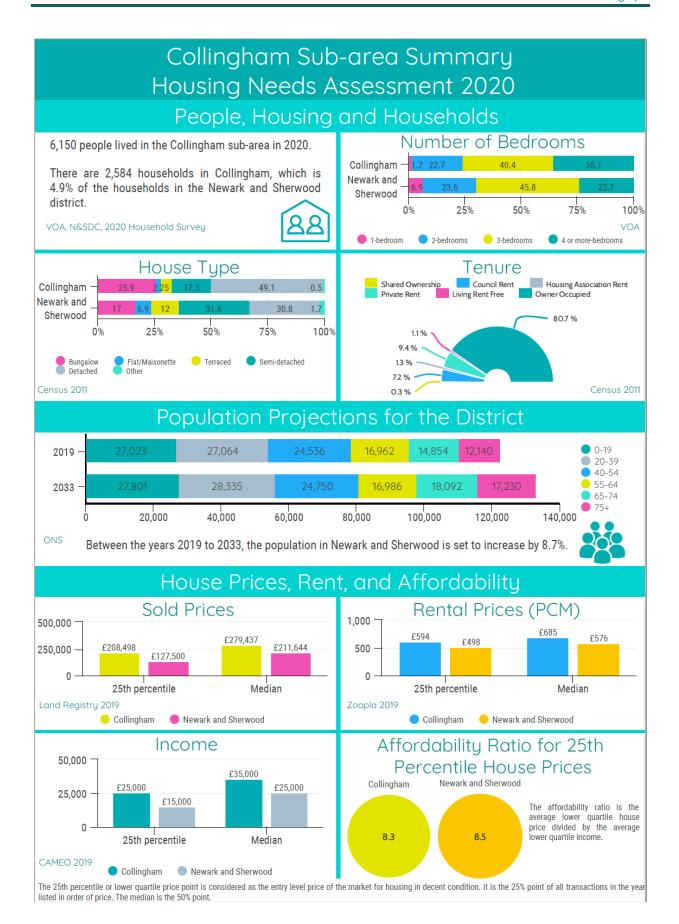
Map 1 Newark and Sherwood District and its sub-areas

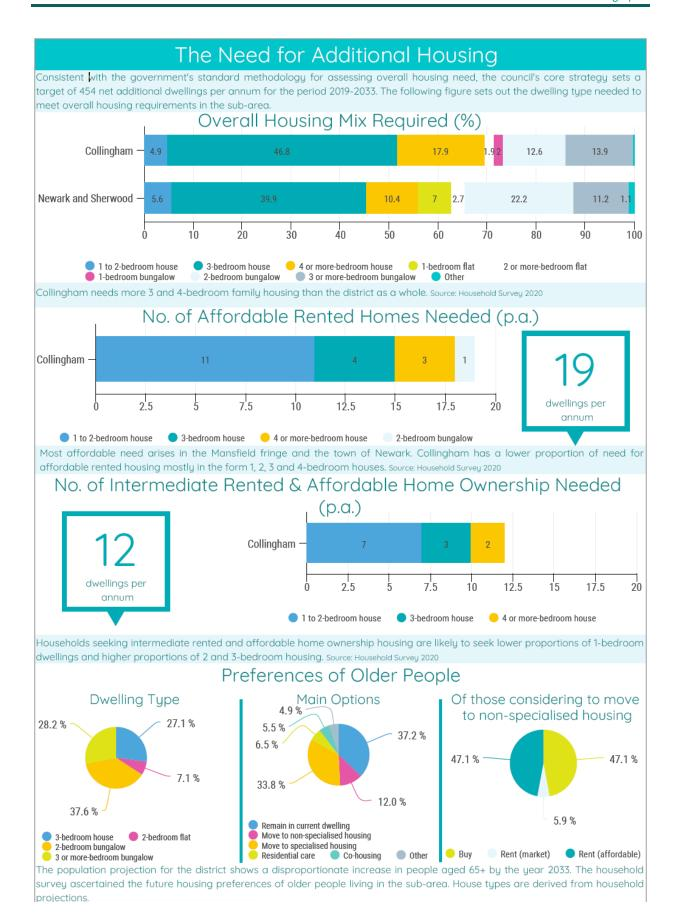


Table 1 Towns and villages located in each sub-area									
Collingham	Mansfield Fringe	Newark	Nottingham Fringe	Rural South	Sherwood	Southwell	Sutton on Trent		
Besthorpe	Blidworth	Balderton	Bulcote	Alverton	Bilsthorpe	Bleasby	Carlton On Trent		
Collingham	Clipstone	Fernwood	Caythorpe	Averham	Boughton	Edingley	Caunton		
Girton	Kings Clipstone	Newark	Epperstone	Barnby in the Willows	Eakring	Farnsfield	Cromwell		
Harby	Rainworth		Gonalston	Bathley	Edwinstowe	Fiskerton	Grassthorpe		
Holme			Gunthorpe	Coddington	Egmanton	Halam	Maplebeck		
Langford			Hoveringham	Cotham	Kersall	Halloughton	Norwell		
Meering			Lowdham	East Stoke	Kirton	Hockerton	Ossington		
North Clifton			Oxton	Elston	Kneesall	Kirklington	Sutton On Trent		
South Clifton				Farndon	Laxton and Moorhouse	Rolleston	Weston		
South Scarle				Hawton	Ollerton	Southwell	Winkburn		
Spalford				Kelham	Ompton	Thurgarton			
Thorney				Kilvington	Perlethorpe	Upton			
Wigsley				Little Carlton And South Muskham	Rufford				
				North Muskham	Walesby				
				Staunton	Wellow				
				Syerston					
				Thorpe]				
				Winthorpe]				

The Collingham sub-area

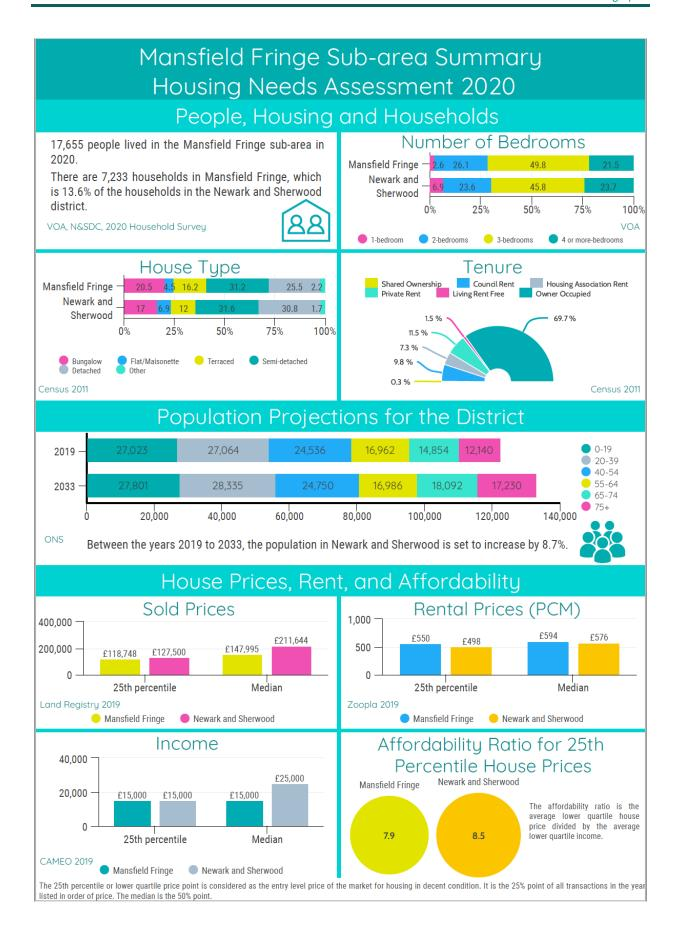


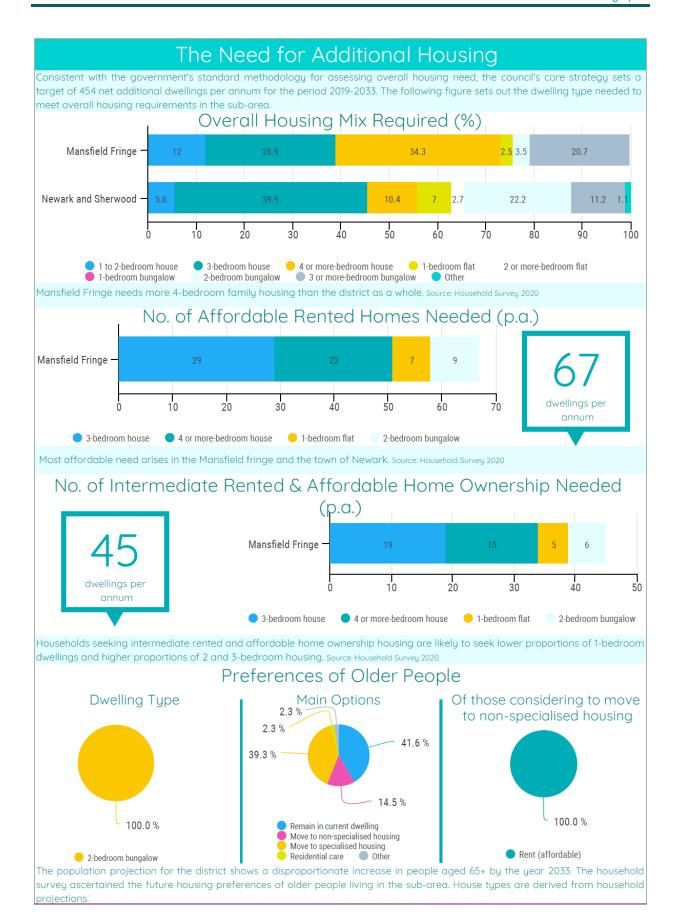




The Mansfield Fringe sub-area

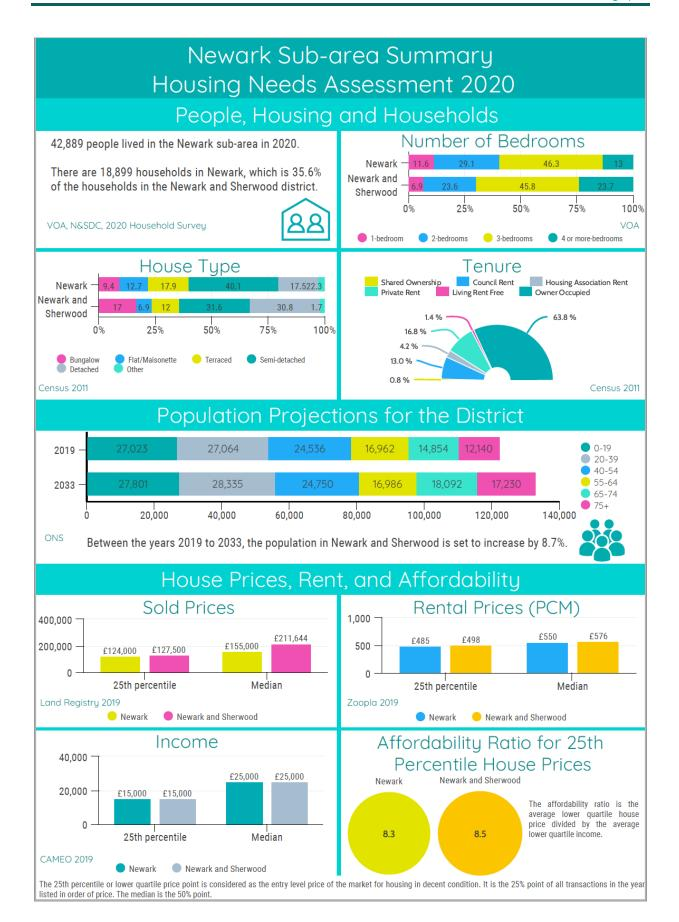


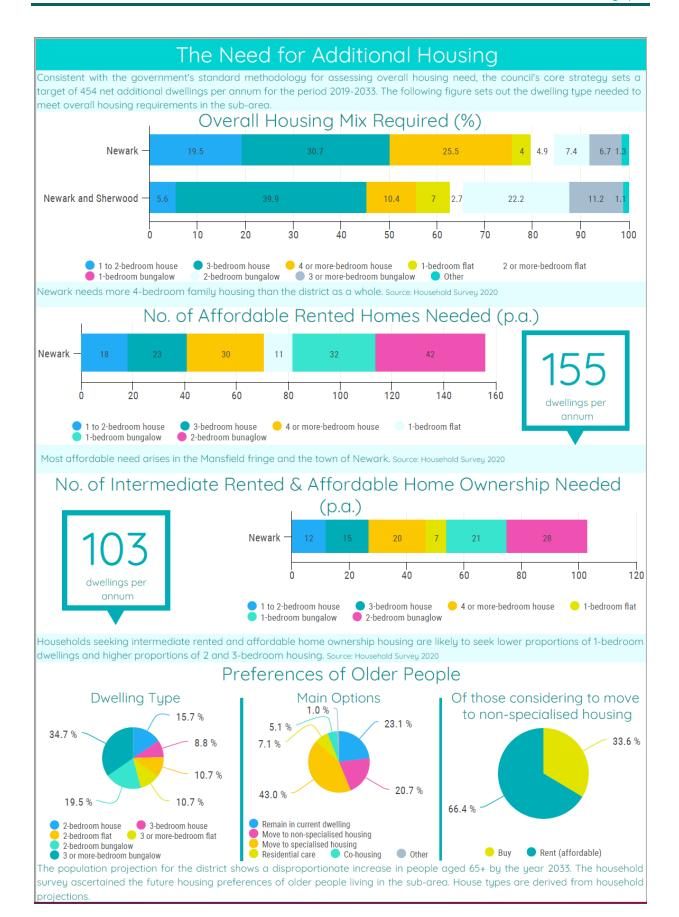




The Newark sub-area

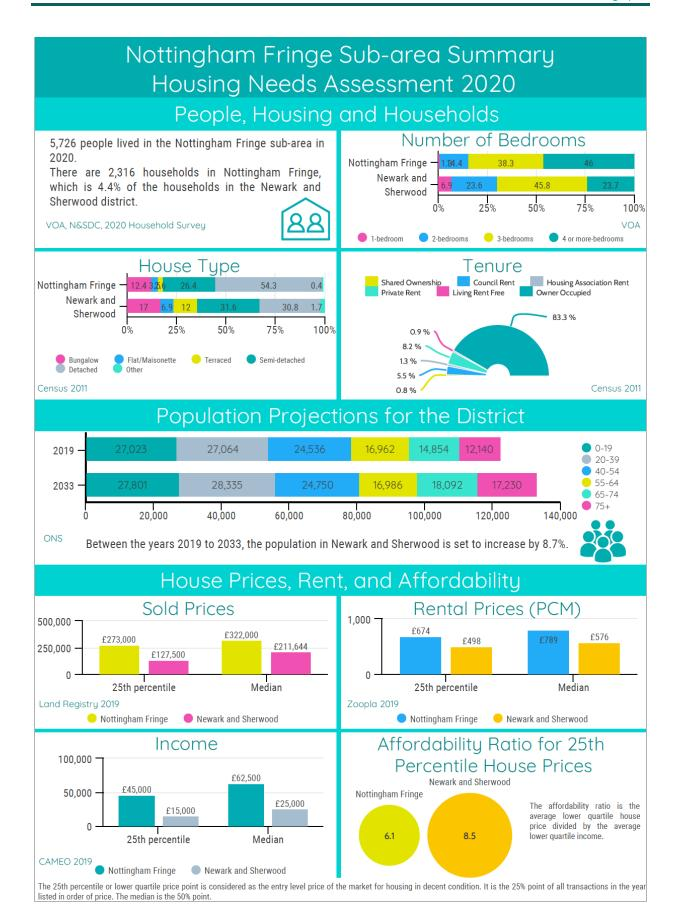


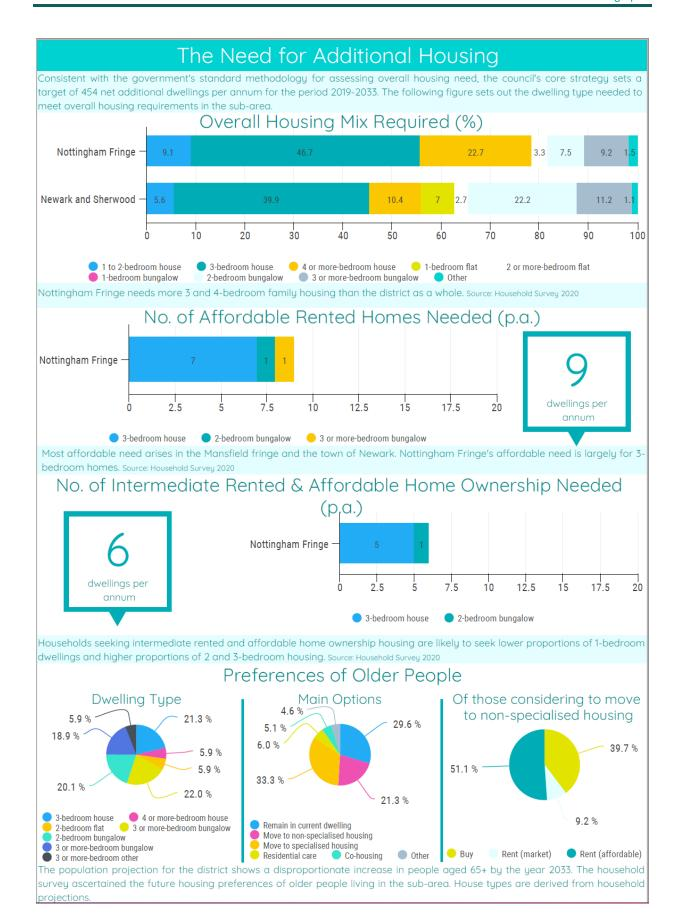




The Nottingham Fringe sub-area

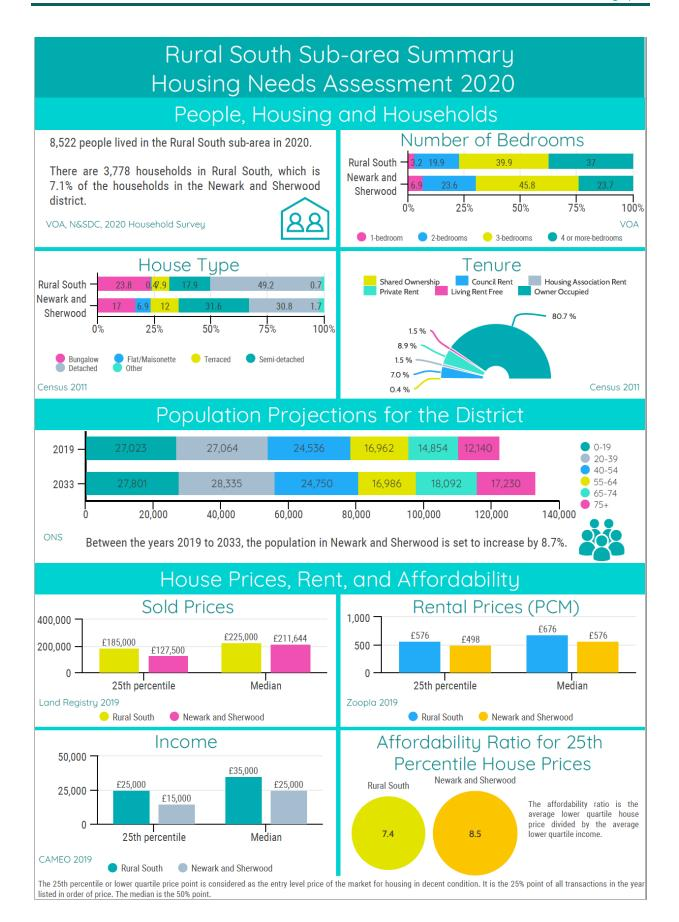


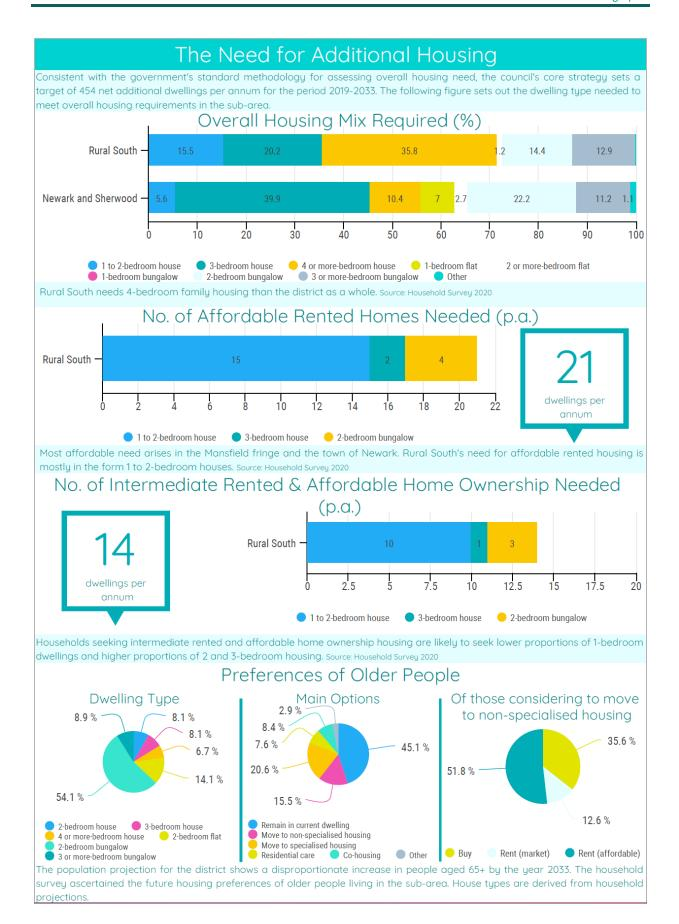




The Rural South sub-area

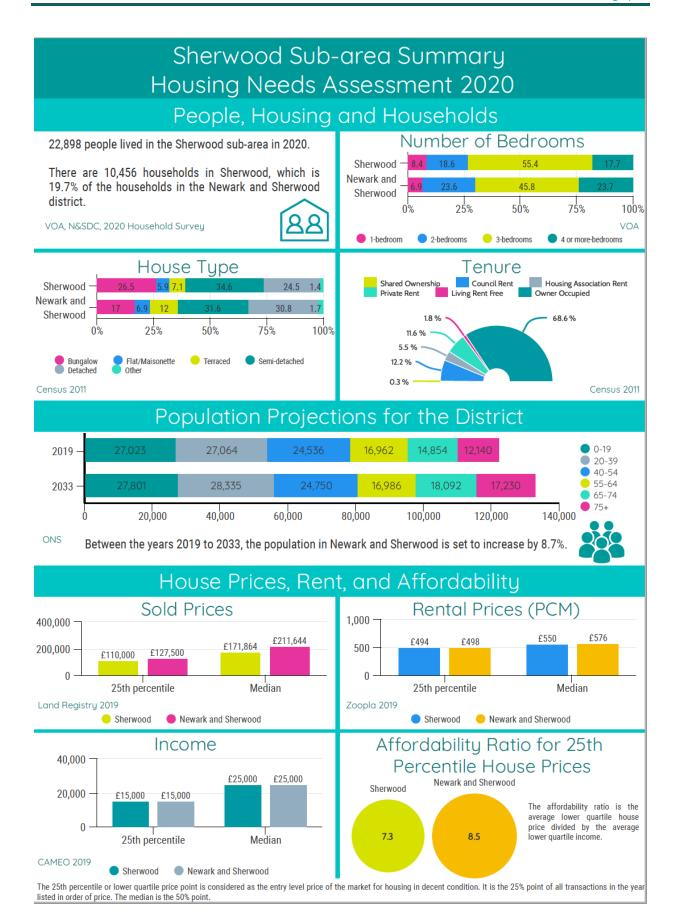


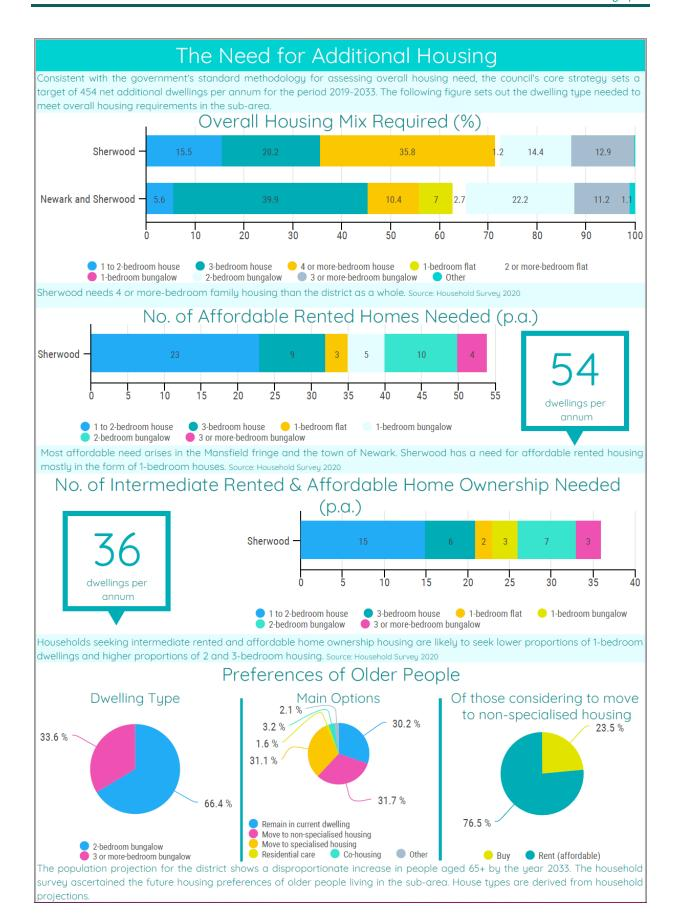




The Sherwood sub-area

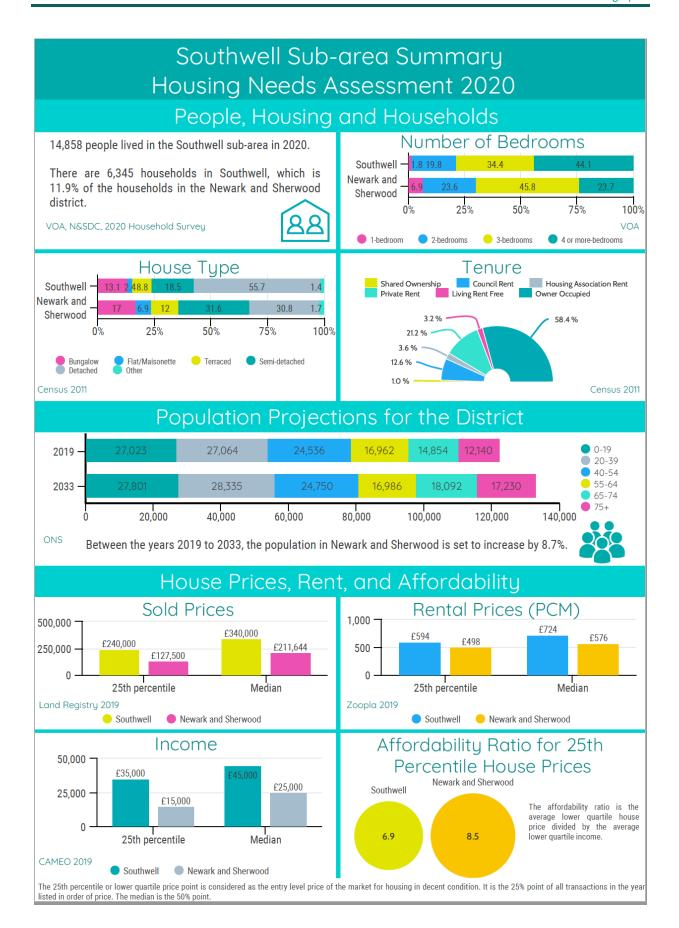


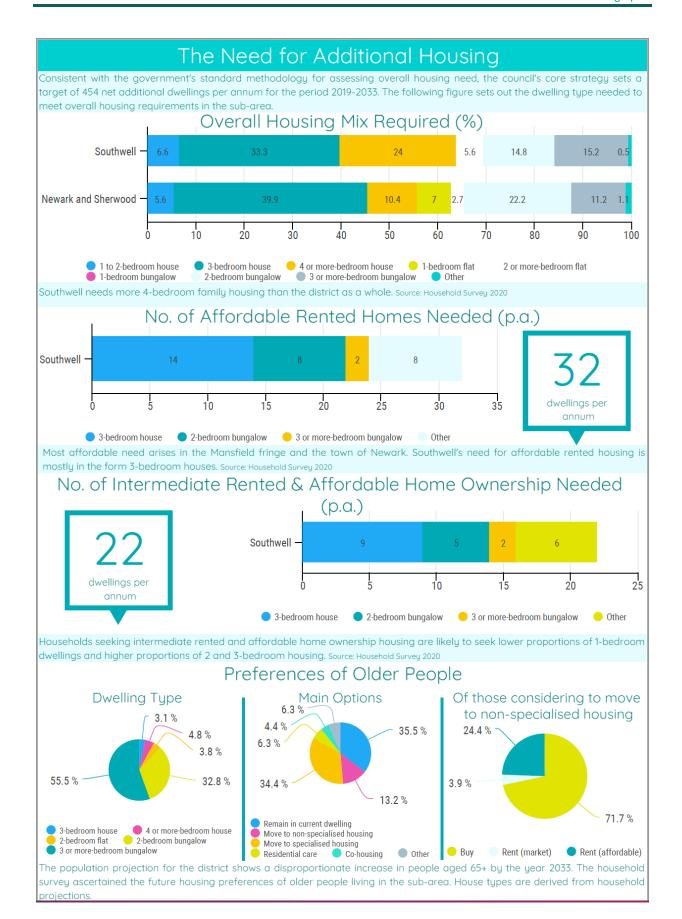




The Southwell sub-area







The Sutton on Trent sub-area



